

A sound based social practice project by:

Ava Clark, Nikki Chen, Shareen Esmail, Amelia Jangula, Allison Kiernan, Allysa Pierre, Jessica Zwick.

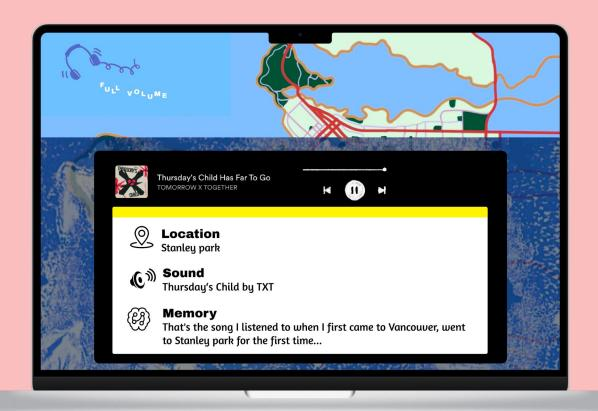


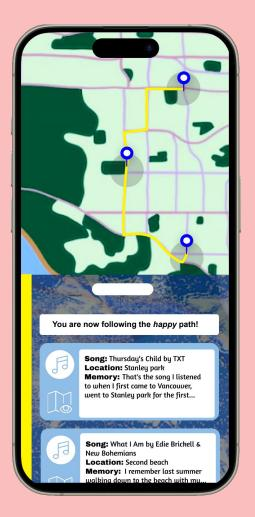
<u>Full Volume - Project Mission Statement</u>

A place-based, digital, sonic experience through the natural environment to connect people through memories.

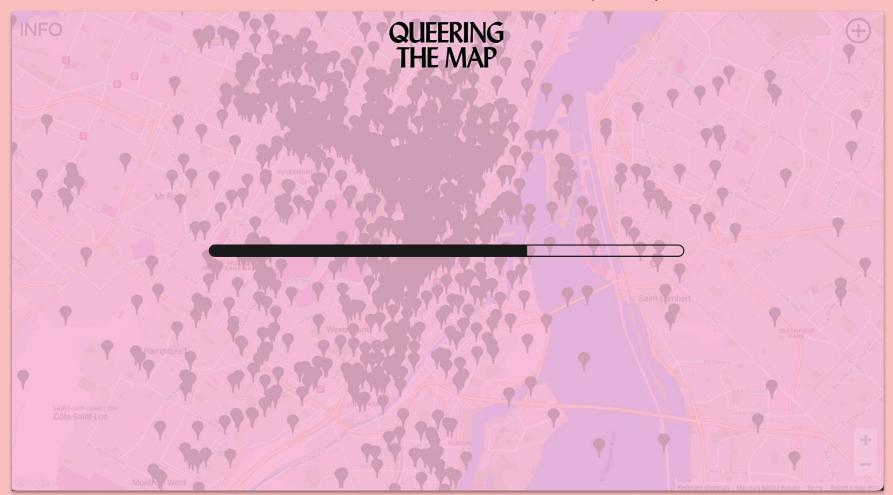


Project Overview Continued - Ava

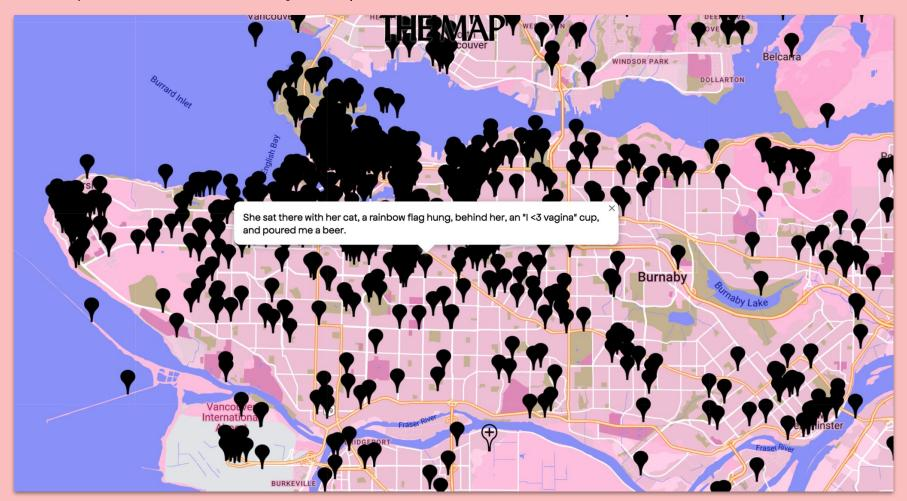




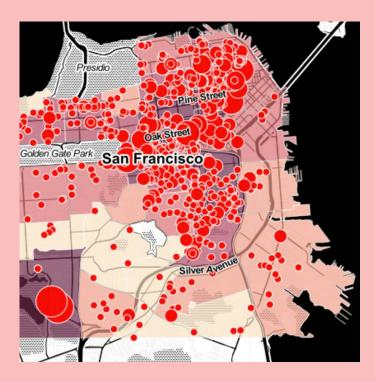
Full Volume began with inspiration from a global digital project: Queering the Map .



The City of Vancouver on Queering the Map

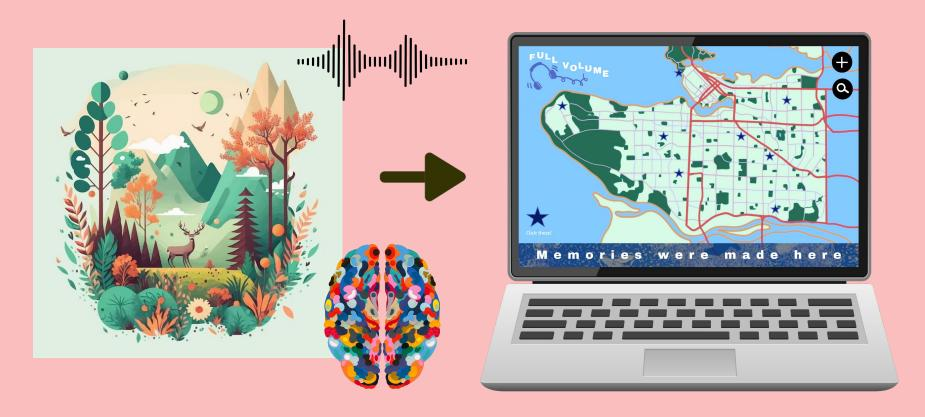


Anti- eviction mapping project





Why combining digital with the natural environment?



Technical Development





Tactile Marketing





Funding and Vancouver



Works Cited

Martin Hogue, "An Illustrated History of the Picnic Table," *Places Journal*, May 2018. Accessed 28 Nov 2023. https://doi.org/10.22269/180522

Maharawal, Manissa M., and Erin McElroy. "The Anti-Eviction Mapping Project: Counter Mapping and Oral History toward Bay Area Housing Justice." Annals of the American Association of Geographers, vol. 108, no. 2, Mar. 2018, pp. 380–89. https://doi.org/10.1080/24694452.2017.1365583.

"Interactive Fund." Creative BC, creativebc.com/services/funding-programs/interactive-digital-media-programs/interactive-fund/. Accessed 28 Nov. 2023

"Funding for Community Placemaking Projects." City of Vancouver, vancouver.ca/streets-transportation/funding-for-community-placemaking-projects.aspx#:~:text=Placemaking%20broadly%20refers%20t o%20a,physical%20improvements%20in%20public%20areas. Accessed 28 Nov. 2023.

"Business Improvement Areas (BIAs)." City of Vancouver, vancouver.ca/doing-business/business-improvement-areas-bias.aspx#bia-directory. Accessed 28 Nov. 2023.